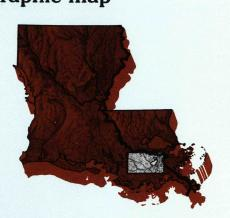
29090-E1-TM-100

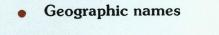
## **New Orleans** LOUISIANA


1:100 000-scale metric topographic map



30 X 60 MINUTE QUADRANGLE SHOWING

- Contours and elevations
- in meters Highways, roads and other
- manmade structures
- Water features
- Woodland areas





Compiled from USGS 1:24 000-scale topographic maps dated 1962-1980. Planimetry revised from aerial photographs taken 1978 and other source data. Revised information not field checked. Map edited 1983 Projection and 10 000-meter grid, zone 15, Universal Transverse Mercator 25 000-foot grid ticks based on Louisiana coordinate system, south zone 1927 North American Datum To place on the predicted North American Datum 1983 move the projection lines 19 meters south and 9 meters east Where omitted, land lines have not been established

Produced by the United States Geological Survey

CONTOUR INTERVAL 2 METERS NATIONAL GEODETIC VERTICAL DATUM OF 1929 ELEVATIONS SHOWN TO THE NEAREST METER

There may be private inholdings within the boundaries of the National or State reservations shown on this map

or are not shown because of insufficient data

THIS MAP COMPLIES WITH NATIONAL MAP ACCURACY STANDARDS

Meters	Feet	*	1	2	3
1 2	3.2808 6.5617	GN MN	4		5
3 4 5 6	9.8425 13.1234 16.4042	1°14′	6	7	8
7	19.6850 22.9659	1°14′ 22 MILS 71 MILS			
8 9 10	26.2467 29.5276 32.8084		2 Pond	on Rouge chatoula	
To convert meters to feet multiply by 3.2808		UTM grid convergence (GN) and 1983 magnetic declination (MN)	3 Gulfport 4 Morgan City 5 Black Bay 6 Atchafalaya Bay		

FOR SALE BY U. S. GEOLOGICAL SURVEY, DENVER, COLORADO 80225 OR RESTON, VIRGINIA 22092

Light duty road, principal street, hard or improved surface .... Other road or street; trail-----Route marker: Interstate; U.S.; State ... Railroad: standard gage; narrow gage..... Bridge; overpass; underpass..... Airport; landing field; landing strip..... National or State reservation boundary..... Land grant boundary...... U.S. public lands survey: range, township; section ... Cemetery; building..... Windmill; water well; spring..... 

A pamphlet describing topographic maps is available on request