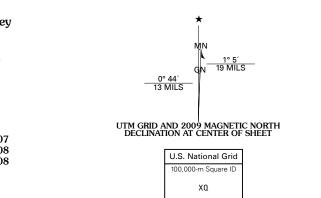



91°37'30"

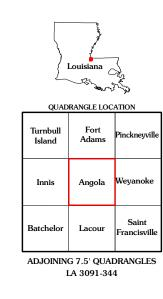
Produced by the United States Geological Survey North American Datum of 1983 (NAD83) World Geodetic System of 1984 (WGS84). Projection and 1 000-meter grid: Universal Transverse Mercator, Zone 15R 10 000-foot ticks: Louisiana Coordinate System of 1983 (south zone) and Mississippi Coordinate System of 1983 (west zone)

.....NAIP, September 2007National Transportation Dataset, 2004 - 2008GNIS, 2008 Imagery.. Roads..... Names..

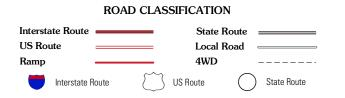


Grid Zone Designation 15R





91°30'



ANGOLA, LA-MS

2009