

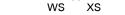


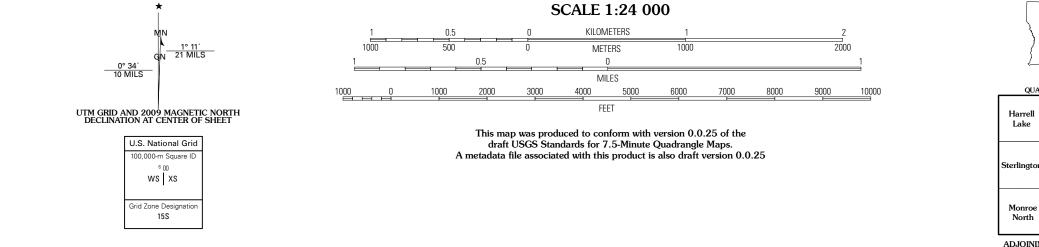
Imagery Roads...

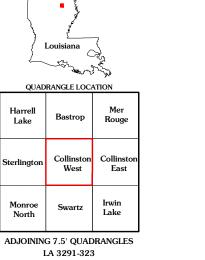
Names..

Produced by the United States Geological Survey North American Datum of 1983 (NAD83) World Geodetic System of 1984 (WGS84). Projection and 1 000-meter grid: Universal Transverse Mercator, Zone 15S 10 000-foot ticks: Louisiana Coordinate System of 1983 (north zone)

.....NAIP, September 2007 ...National Transportation Dataset, 2008 .....GNIS, 2008









## COLLINSTON WEST, LA

2009